

Twinning Project MK 13 IPA EN 02 17

"Strengthening the capacities for effective implementation of the acquis in the field of nature protection"

STUDY TOUR TO FINLAND Report D 3.6. - 1



22 - 29 SEPTEMBER 2018

List of participants:

	NAME AND SURNAME	POSITION
1	VLATKO TRPESKI	BC Project leader, Head of Nature Department, MoEPP
2	SASHKO JORDANOV	BC RTA, Head of Unit for Natural Heritage Conservation and NATURA2000, MoEPP
3	SMILJKA TENEVA	Advisor in the Unit for Natural Heritage Conservation and NATURA 2000, MoEPP
4	ISUF FETAI	Junior Associate in the Unit for Natural Heritage Conservation and NATURA 2000, MoEPP
5	DANIELA KAMCHEVA	Junior Associate in Unit for Biodiversity, MoEPP
6	EDITA ZEKJIROVIKJ	Junior Associate in Unit for Natural Heritage Conservation and NATURA2000, MoEPP
7	VLADO ATANASOVSKI	Advisor in the Unit for Spatial Planning in PA and Geodiversity in the Nature Department, MoEPP
8	NIKOLINA BOSILKOVA	Administrator in Nature Department, MoEPP
9	SUAD ABAZI	Junior Associate in unit for programming and monitoring of tbe implementation under the instrument for pre- Accession Assistance, Department for EU, MoEPP
10	BURBUQE HAXHIJAHA	Advisor in the Cabinet of the Minister, MoEPP
11	AMET AXHIU / ADJIU	Director, National Park Pelister
12	AJMAN AL ALLA	Head of Sector, Prespa Lake – Monument of Nature, Resen municipality
13	PECE CVETANOVSKI	Head of Sector, National Park Pelister
14	BILJANA STEVANOVSKA	Twinning Project RTA Assistant
15	ARTO AHOKUMPU	Twinning Project RTA

Program and key topics:

Date and time	Торіс		
Place and host			
Saturday 22.9. bus transportation from Skopje to Pristina and flight Pristina - Helsinki, Accommodation in Helsinki			
Da	y one: Sunday 23.9.2018		
11:35- 15:30 Vallisaari Island, Manager of customer services Pekka	11.35, by JT-laine boat to the VallisaariIsland. 15 minutes boat trip from the central market place of Helsinki.		
Koponen	Vallisaari and Kuninkaansaari, embraced by the sea, have served as the home and workplace of hundreds of people and as the place of military service for thousands of soldiers for more than a decade. Military use ended some years ago and after that the management of the area was given to Parks and Wildlife Finland with the aim to establish a protected area with recreational services. The island opened for visitors in 2016 and is now hosting ca. 80 000 visits annually, mainly in summer season.		
	Vallisaari is the most diverse nature destination in the metropolitan area. A record-breaking number of species tell a tale of coexistence between humans and wildlife. Before the opening of the area, P&WF conducted an exhaustive nature inventory including habitat mapping. Based on the data, a conservation plan was made which also includes zoning of the area. Active management of habitats was especially oriented towards increasing the open meadow habitats, which are important for butterflies and other insects - one can find more than 1000 butterflies		
	and other insects - one can init more than 1000 butternies and moths in the island. Big part of the practical work was done by volunteers, partly in co-operation with WWF Finland. Another goal was to protect areas where valuable old dead trees are dominant. A freshwater pond inside the island is a home to numerous bats, which are protected by Habitat Directive.		
	Recreational plan was made taking into consideration the conservation values. In two years time basic infrastructure was built including nature trails (3 and 2,5 kilometres), info boards and signposting, rest stops/picnic sites, water supply, composting toilets and a small pier for boats. Also, sites for cafes and restaurants were built and venues are now rented to private entrepreneurs. The construction work was planned and supervised by P&WF personnel, but the practical work was mainly done by prisoners from Suomenlinna Prison (Castle of Finland - an island next to		



the Vallisaari, also World Heritage Site). Six to eight prisoners have been working constantly in the island for constructing and maintaining facilities. This is part of the social responsibility program of P&WF. Main parts of visitor facilities are made by metal, which fits well in semiurban areas and is cost-effective solution in marine circumstances.

The island has numerous old buildings and fortifications which offer a lot of potential for development of activities in the island - if money for renovation will be available. Right now co-operation with artists is increasing. During the weekend a special event Flash Vallisaari with light art was organized by Flash Finland Association with 1500 visitors. Also other artist groups are organizing events in the island. In 2020 Vallisaari will be the main forum for Helsinki Marine Biennale for Art. This kind of approach increases the number of visitors, local ownership and support among the people in metropolitan Helsinki area.

Links: http://www.nationalparks.fi/vallisaari

Day two: I	Monday	24.9.2018
------------	--------	-----------

7:30 →	Breakfast
9:00, MoE Finland	Ministry of Environment Finland,
Marina von Weissenberg	Links: <u>http://www.ym.fi/en-US</u>
	Presentation on the task of MoE in general and Biodiversity
	Unit in particular; MoE Strategy 2030
	Minister of Environment is responsible for environment,
	housing and energy issues (energy issues are not in the
	MoE). It has three departments and a Unit for biodiversity is
	part of Environment department. The number of staff is 25.
	Presentation on the MoE strategy 2030, a better
	environment for future generations.
	Mission: Building a sustainable living environment and
	growth.
	Objectives:
	1) Good environment and diverse nature
	2) Carbon neutral circular economy society
	3) Sustainable urban development



Goals for Objective 1:

- a) A good status of the Baltic Sea has been achieved
- b) Loss of biodiversity has been halted and a favorable status has been secured
- c) Development of the living environment enhances human wellbeing
- d) Environmental risks have been identified and they are being managed

The strategy has also clear table of objectives \rightarrow priorities \rightarrow Indicators

File: MoE Strategy 2030.pdf

In the presentation "Natura 2000 legislation" basic facts for applying Article 6(3) in the Habitats Directive: impact assessments and permission procedures are presented. According to the Nature Conservation Act "If a project or **plan**, either individually or in combination with other projects and plans, is likely to have significant adverse effect on the ecological value of a site included in, or proposed by the Government for inclusion in, the Natura 2000 network, and the site has been included in, or is intended for inclusion in, the Natura 2000 network for the purpose of protecting this ecological value, the planner or implementing body of the project is required to conduct an appropriate assessment of impact. The same shall correspondingly apply to any project or plan outside the site which is likely to have a significantly harmful impact on the site." This kind of evaluation is obligatory for all kind and size of activities including planning documents. Finnish experiences can be used in Macedonia when finalising the proposal for a Rulebook for Appropriate Assessment. File: <u>Natura 2000 legislation.pdf</u>

According to the presentation on Natura network in Finland the number of SCI (Habitat Directive) sites is 1280, SPA (Bird Directive) sites 129 and SCI/SPA sites 311, totally 1730 sites covering 14,1 % of the area of Finland. The network is mainly based on existing conservation areas, 10 % of the network are new areas. The identification of these areas was done by the personnel in Metsähallitus P&WF and Regional Environmental Centres. On national level the identification of Natura areas was coordinated by a group where several ministries had their representatives. Nationally the areas are protected by seven different acts, mainly by Nature Conservation Act, Wilderness Act and Water Act. The restrictions and management goals are based on the requirements of these acts. **File:** <u>Natura network in Finland.pdf</u>

Additionally, a Power Point file on Natura management strategy was given (<u>N2000_management_strategy.pdf</u>);

4dfined to cover all needed activities, which is precondition for functional public administration. Ministry of the Environment Ministry of Environment <		but its content was mainly presented in Metsähallitus, Parks and Wildlife Finland by Mervi Heinonen.	
Helsinki13:30 → Natural Historical Museum of Helsinki Professor Leif SchumanLuomus, Natural Historical Museum of Helsinki is independent part of Helsinki University. It has units for 		Water Framework Directive. The presentation also included the overall structure of Finland's environmental administration. The role of different organizations is clearly defined to cover all needed activities, which is precondition for functional public administration. Ministry of the Environment Housing Finance and Development Finland (ARA) Water Framework Directive is implemented in Finland by drawing Water Management Plans for eight river base districts. Applying Directive required ten year process, where basic legislation was compiled, a lot of new research was done and several national and regional working groups were involved in the preparation of water management plans.	
	13:30 → Natural Historical Museum of Helsinki	Lunch and walk to the Natural Historical Museum of Helsinki Luomus, Natural Historical Museum of Helsinki is independent part of Helsinki University. It has units for Botany, Zoology, Natural Science and Biodiversity Informatics. The number of permanent staff is ca. 100, budget 11,5 M€ and it has 13,3 million specimens. Luomus has extremely important role in species conservation in Finland, they do not only maintain collection but also analyse the trends on species distribution and populations. They do research in conservation biology and methodology. They participate in Red List evaluations and their personnel is involved in many important national working groups. Ministry of Environment has provided funds for them to set up the Finnish Biodiversity Information Facility - Laji.fi, which is a national database containing information on all species. That service is open both for conservation professionals in different administrations and all citizens supporting the approach of open data and citizen science. Last but not least, Luomus has important role in environmental education.	

14:10 Kari Lahti







15:10 Satu Jovero



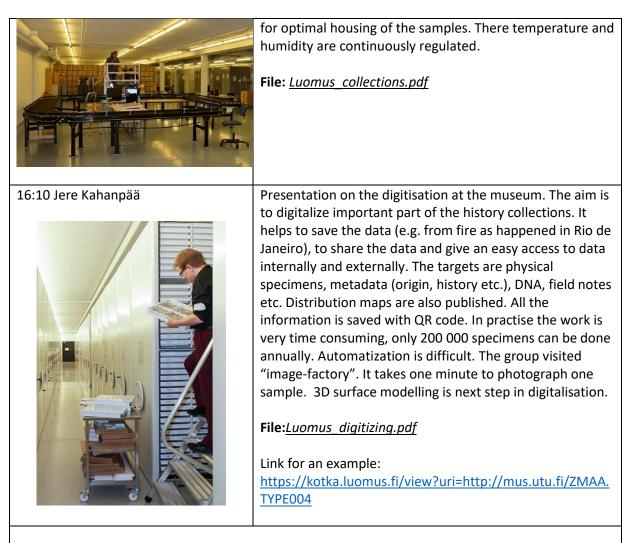
FinBIF - Finnish Biodiversity Information Facility, LAJI.FI or SPECIES.fi is web based service which has 176 information sources, 31 873 different species and 30 548 415 observations. It compiles Finnish biodiversity information to one single service for open access sharing. Luomus has co-operation agreements with the organizations, which has primary databases, e.g. with Metsähallitus P&WF, Finnish Environmental Research Center, Universities etc. Information from all national collections have been integrated into the system. When these primary databases are updated, the new information goes automatically to the service. Private people can also upload their own findings into the service and they are classified as "unreliable" information until professionals, often volunteers, approve the finding and change the status "reliable". Sensitive data, e.g. nests of Golden Eagle (totally data on 160 species), is classified as sensitive data and it is open only for public authorities.

The data in Laji.fi is widely used in decision making, e.g. in natural resource planning, land use planning, species conservation, Red Data books, EU reporting, and in fight against Invasive Alien Species. In research, it is used in species surveys and indicating climate change. Service has also important role in providing education for the schools and universities as well as in raising public awareness.

File: <u>Luomus_species_data_service.pdf</u>

Satu Jovero presented the exhibition in Luomus. Climate change was chosen as a topic for exhibition and they decided to make and exhibition with big mammals, e.g. mammoth, which disappeared from earth ten thousand year ago. Big animals help to tell an interesting story, on the reasons for which the people survived and mammals did not when temperatures were rising. With a story, people start themselves to think what the consequences of the different kind of decisions might be. Another part of the climate exhibition is a collection were wildlife is presented from different part of the world. It clearly showed that same features of animals are prevailing in similar conditions even though the species are different.

15:50	The collections in Luomus consist of 3,3 million plant and
Jaakko Mattila	fungi specimens, 9,8 million animal specimens and
	additionally some hundred thousands of living strains of
	plants and geological and paleontological samples. Now
	1,2 million specimens are digitalized. Oldest specimens are
	from early 1800. The museum has special collection halls




Day three: Tuesday 25.9.2018

7:30 →	Breakfast
<text></text>	SYKE, Finnish Environmental Centre is working under Ministry of Environment. Additionally, Ministry of Forest and Agriculture is guiding the work related to water resources management. It has ca. 580 person, of which a third is qualified to doctoral level and annual budget is over 50 M€. Biodiversity center has ca. 80 people. The main working areas consist of water, Baltic sea, climate change, consumption and production, ecosystem services, built environment and environmental information. All key actors in the society are involved as partners - co- operation is part of the working approach. SYKE is also active in international co-operation. Biodiversity projects has been implemented e.g. in North Western Russia, Balkan area and South Africa.
	File: <u>SYKE in brief.pdf</u> File: <u>SYKE international referensses EN.pdf</u>

	Links: <u>http://www.syke.fi/en-US</u>
9:35 Sari Mitikka	Presentation on Monitoring of inland waters in Finland
<complex-block><u<image></u<image></complex-block>	For reporting of Water Framework Directive, Finland is divided into eight river basin districts. The number of monitoring water bodies consist of 4700 lakes, 2000 rivers and 276 coastal sites. 15 Centers for Economic Development, Transport and the Environment (ELY) are responsible for planning of river basin management in their respective districts and coordinating monitoring programs. In practice monitoring is divided into two parts: 1) monitoring carried out by water authorities paid by the government budget and 2) local pollution control monitoring paid with polluter pays principle. Results are integrated into a joint data base, which is maintained by SYKE. They are also responsible for reporting to the EU. Persons working in the field in Finland are able to show their competence by certifying their personal skills based on the international standard ISO 17024. The certification system has been designed to ensure that sampling personnel have enough experience and expertise to do their job well even under difficult circumstances.
	According to latest results 64 % of rivers, 85 % or lakes and 27 % of coastal waters have high or good ecological status. Main pressures are eutrophication due to nutrient loading especially from agriculture, climate warming, harmful substances from industry, especially from mining and different kind of water works. Finland has 3800 important groundwater areas, of which 350 are classified as risk areas. File: <u>Monitoring of inland waters.pdf</u>
10:10 Pekka Härmä	Land monitoring by satellites has a long history in Finland since late 1980's. CORINE Land Cover is land monitoring in panEuropean scale; Finland has done it four times, in 2000,
	2006, 2012 and 2018. Land monitoring is based on integration of spatial data sets available from various national monitoring programs: e.g. Forest: National Forest Inventory; Agricultural areas - Land parcel information system and Topographic database from National Board of Survey. Additionally, interpretation of multitemporal satellite images is used.
20 m raster data	Outputs (products) are high resolution data for national usage; e.g. land cover map and changes in 20 meter raster. Same data serves EU monitoring purposes for reporting on land cover and changes. Data is freely available for all in open data portal of SYKE: <u>www.syke.fi/opendata</u> . For

	professional use the data is available via map interface. In the future satellite images will be available more frequently. Airborne Lidar data (full cover in Finland 2019) makes it possible to make 3D models for the land. Lidar data could be the most cost effective monitoring method e.g. in open alpine areas in Pelister NP and other mountain areas in MK. File: <u>Corine Land Cover.pdf</u>
<image/> <caption></caption>	 Monitoring of threatened and Habitat's Directive vascular plants. The Finnish Nature Conservation Act obliges the environmental authorities to monitor the populations of threatened species. Also, EU requires reporting on the Habitat's Directive species every 6th year. The aims of monitoring are: To detect trends in populations / species / biodiversity on different geographical scales (international, national, local) To identify species which are in most urgent need of action To evaluate success of conservation measures or management The difference with inventory and monitoring is that the result of inventory is an observation and you can make e.g. distribution maps based on the observations. When you repeat inventories in different years you are able to estimate the trend of the population (e.g. growing or declining) and thus monitor the status of the species. Monitoring is analyzing of inventory data from different places and era. In practice monitoring data is mainly collected by public authorities (ELY-centres and Metsähallitus/Parks and Wildlife Finland specialists) and voluntary botanists. Monitoring is carried out in 1-5-20 years intervals depending on the species and the data is stored in national databases. Data analysis relates to e.g. Red Lists and EU reporting. Analysis is done by specialists groups (in Finland more than 15 groups are responsible for different species groups) where government officials have chairman and secretary responsibilities and members can be experts from universities, research centers. Many volunteers are participating to the work of the groups without
	compensation. This secures that all the available knowledge is around the table when national analysis is done. There are 334 taxa among the threatened plant species which corresponds to 27 % of all taxa. Main habitats for threatened species are traditional rural biotopes like

	 meadows and pastures as well as shores, forests and Lapland mountain area (fells). Main threats are overgrowing, drainage, intensive forestry, land use pressure and climate change. File: <u>Direktive vascular plant monitoring.pdf</u>
11:15 →	Lunch break
12:30 Sashko Jordanov	MSc. Sasko Jordanov, Head of the Unit on Protection of Natural Heritage and Natura 2000, Nature Department of the MEPP, presented the current state of the natural heritage, with reference to the national legislation, the international conventions, the EU habitats and birds directives, protected areas, activities for identification of EU habitats and species and ongoing nature protection projects in Macedonia for 15 personnel from SYKE.
13:05 Janne Heliölä	Butterflies as biodiversity indicators in the EU and Finland.
Sn Sn Z5m Z5m	 Butterflies have many advantages as biodiversity indicator: Species & their habitats are well known Sensitive to environmental change Easy to observe and identify on field Good methods for monitoring & analysis Voluntary recorders (often) available → monitoring is cost-efficient Long time series available in several countries Finland started systematic monitoring in 1999 and 30 - 60 sites are monitored annually. Coordination responsibility is in SYKE and practical work is done by volunteers. The method is transect counting, which gives quantitative, comparable data on the abundance of individual species. In Europe more than 20 countries are doing butterfly monitoring in similar way.
	File: <u>Syke_buterflies monitoring.pdf</u>
13:30 Juha Pöyry	Finish moth monitoring scheme (Nocturne) was launched 1993 and since late 90s the focus has been on forest habitats. The method is to use light traps, which are emptied once in a week. Throughout the country 240 trap sites are identified, of which e.g. in 2017 was 60 sites in active use. SYKE is coordinating the work. Maintenance of traps was done by regional environmental authorities until



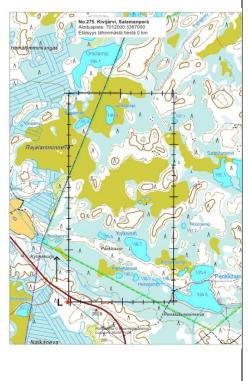
2015, but now increasingly by volunteers. Identification of species is done by ca. 90 volunteers. In 1993 - 2015 the data contained a total of 6,6 million specimens with 733 macro-moth species. The report of the main results 1993-2012 (20yrs. In 2016) can be found:

https://helda.helsinki.fi/handle/10138/161221

According to the report, several moth species of southern origin have strongly increased in abundance, whereas northern species have declined. Also multivoltinism, i.e. production of more than one generation during the season, has increased with the strongest change in southern parts of the country. Main reason for this is global warming.

File: <u>Finnish moth monitoring scheme.pdf</u>

14:00 Raimo Virkkala



Finland has a long tradition on bird monitoring starting from 1950's. Winter bird counting includes 500 routes annually, counted in late autumn, mid-winter and late winter. The results are used as national habitat specific indicator. According to the data, the number of forest species is only half now comparing to 1960's and number of urban species is three times higher.

Monitoring of breeding bird species is standardized 2006. The method is line transects, 6 km long line (1 x 2 km rectangle). The network of rectangles covers whole Finland in 25 km interval. 200 - 300 routes are counted annually by more than 100 volunteers. Counting takes place in one morning (c. 4-9 am) in the beginning of June. According to the results, central gravity of bird population is shifting towards north east ca. 16 km in decade due to climate change.

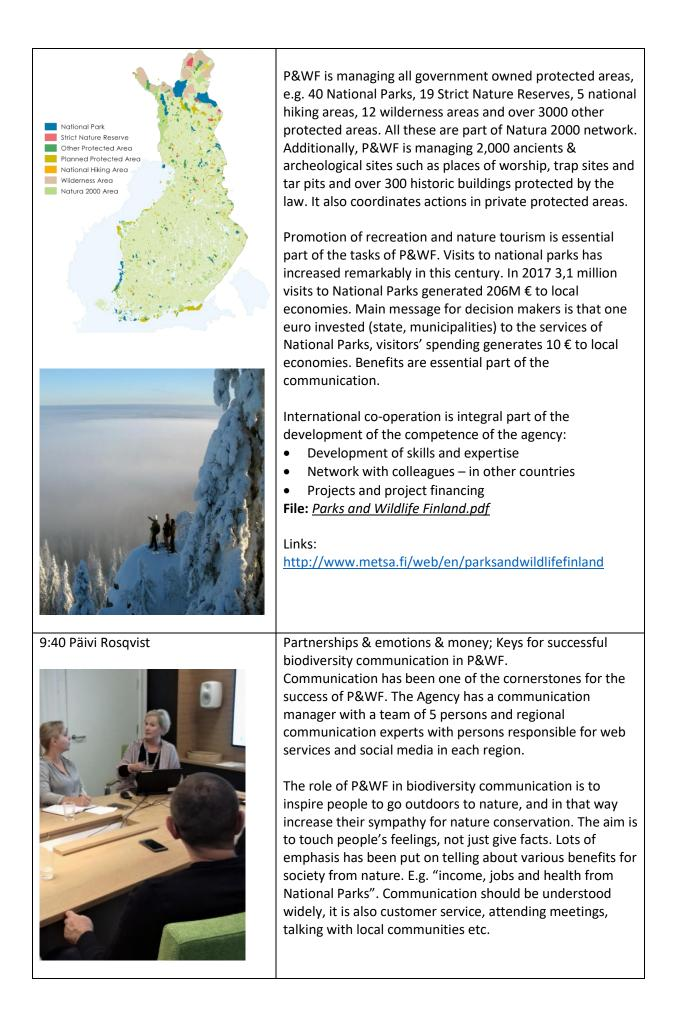
Monitoring of inland water birds have been done for population status (pair counts) since 1986 and for reproductive output (brood count) since 1989 in cooperation between Natural Resources Institute Finland (LUKE) and the Finnish Museum of Natural History (LUOMUS). Volunteer hunters and bird watchers do most of censuses. Results reported in August before hunting season

Finland has published three bird atlases, latest from 2006 - 2010. Bird Atlas describes the species occurrence in 10 x 10 km square and indicates possible, probable or confirmed

LINTUATLAS 2006-2010	
Cugnus cugnus Laulujoutsen	breeding. More than 5000 bird watchers participate voluntarily to the work.
SELVITYSASTE Erinomainen	voluntarily to the work.
hyvä Tyudyttävä Valttävä Satumaisteloja	Overall information on bird monitoring in Finland.
LaJIN FESINĂ • Varea 2193 • Todemnikšinen 388	http://www.luomus.fi/en/participate-monitoring
• Mahdollinen 533	
	File: <u>bird monitoring.pdf</u>
14:40 Jukka-Pekka Jäppinen	Jukka-Pekka Jäppinen described other activities in SYKE.
	2015 they published a study "Towards a Sustainable and
	Genuinely Green Economy. The value and social
	significance of ecosystem services in Finland (TEEB for
	Finland)". The project aimed to initiate a systematic national process for the integration of ecosystem services
t t	and related biodiversity (i.e. natural capital) into all levels
	of decision making.
	https://helda.helsinki.fi/handle/10138/152815?locale-
	attribute=en
	Other new "openings" are e.g. studies for evaluating the
	relationship between biodiversity and health and creating mechanisms for ecological compensations. Already more
	than 50 enterprises are introduced in models for
	compensations.
14:55 Riku Lumiaro	Riku Lumiaro is working in SYKE but his is also a board
	member in The Finnish Association for Nature
ENOMP.	Conservation. According to him, co-operation between
13 AV	NGOs, government environmental authorities and businesses is needed and in general it is functioning well in
	Finland. Biodiversity monitoring is not possible without
2	volunteers and NGOs are doing a lot of coordination work
	for organizing voluntary activities. A lot of expertise is
	outside of the authorities and they can participate to work
C. A. S	through NGOs. However, sometimes NGOs have strong
Carlone V	opinions against government institutions, but it does not
003	stop the co-operation. The role of NGOs and government
	officials is clear for both parties.
15:10	Niko Leikola gave a presentation on Natura 2000 databases
Niko Leikola	and Standard Data Form tools.
	Each Natura 2000 site in the member state has its own
	Standard Data Form containing site-specific information on
	SITE IDENTIFICATION

SDF Manager Natura 2000 Standard Data Form Manager Manage SDFs Manage SDFs Perform Checks Import SDFs Import SDFs	 SITE LOCATION ECOLOGICAL INFORMATION SITE DESCRIPTION SITE PROTECTION STATUS (OPTIONAL) SITE MANAGEMENT MAP OF THE SITE All the data is collected in European Environment Agency (EEA) and can be openly read by browser. The content of the Natura 2000 Standard Data Form should be updated regularly based on the best available information for each site of the network; Finland started the first exhaustive update in 2014 and the work still continues. National system for updating of standard data forms is nowadays part of Metsähallitus, P&WF databases.
	File: <u>Natura_2000 Standard dataform update.pdf</u>
Day f	our: Wednesday 26.9.2018
7:30 →	Breakfast
9:00 Metsähallitus, Parks and Wildlife Finland Stig Johansson	Presentation on the role and duties of Metsähallitus, Parks and Wildlife Finland
	 Metsähallitus is a state enterprise governing all state- owned lands and waters. It has business activities like forestry and selling of holiday plots and forest estates. It also has public administration duties and services such as management of protected areas and organizing sustainable hunting and fishing in government lands. It manages 1/3 of total land area of Finland. Parks & Wildlife Finland is a Metsähallitus unit for public duties and it is responsible for conservation of nature and cultural heritage management of protected areas, including National Parks outdoor recreation, promotion of nature tourism sustainable game and fisheries fishing and hunting permit sales

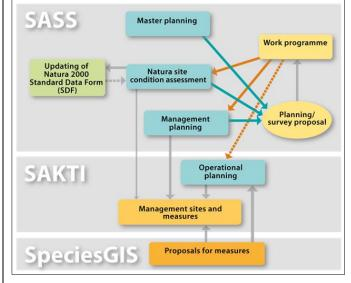
HISTORICAL SITES AS TREASURED SIGHTS P&WF's activities are largely financed from the national government budget. Additional funding is obtained from EU programs and fees paid for hunting and fishing permits. P&WF has staff all over the country: 505 person years in 2017 in central unit and in four regional units. Additionally, it has more than 3000 volunteers annually and prisoners are involved in the work accounting 60 man-years.



Key messages (NHS is nowadays P&WF): Metsähallitus NHS manages responsibly the most beautiful Finnish natural attractions. Unique natural attractions enhance health, local economies and employment. Metsähallitus NHS enables everyone to enjoy outdoor life in the wild.	 It is important to create alliances and partnerships and thus get others talk on behalf of you - e.g. volunteers and nature advocates. Key results: Funding is secured in comparison with other state organisations Numbers of visitors are growing in NP's and Visitor Centres Nature and "happiness from nature" is a national trend Lots of support for P&WF, when we have faced cuts in financing or other problems Through EU funded projects, nature conservation is seen in a more positive light in the countryside Next steps include more emphasis on lobbying, developing new and creative ways to inform about conservation work and intensify co-operation with tourism sector. File: <u>Communications_PWF.pfd</u> Link: Branding biodiversity by Futerra: https://www.wearefuterra.com/wp-content/uploads/2018/03/Branding_Biodiversity.pdf
<image/>	 Geographic information system for protected area management = ULJAS integrated geographical information system, which was/is financed by MoE and used by all government nature conservation organisations. Uljas subsystems for protected area management are owned by Parks & Wildlife Finland SATJ = Protected area information system (launched into production 9/2014). It contains information on established protected areas (PA) and sites reserved for conservation SASS = Protected area management planning and monitoring system (launched 4/2015). It is used for Master planning for management of Natura 2000 sites Natura 2000 site condition assessment (NATA) Natura 2000 Standard Data Form (SDF) maintenance Management planning of Natura 2000 sites and other protected areas (e.g. national parks, wilderness reserves) SAKTI = Protected area habitat management system (launched 6/2015). It is used for management of protected area habitat information from state and private protected areas



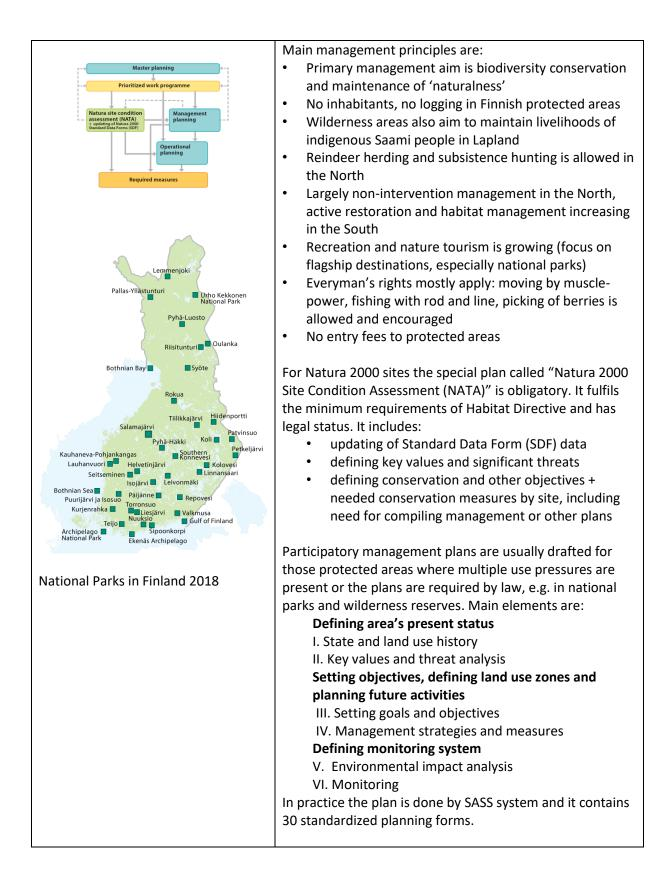
- operational planning of management measures
- LajiGIS = Species information management system (launched 11/2015), contains
 - Species nomenclature, taxonomy and conservation status (e.g. national red-list, EU Habitat Directive annex listing)
 - Data from terrestrial, freshwater and marine inventories, surveys and monitoring
 - Threats and pressures on species occurrences
 - Proposed and implemented management measures
 - Inventory/survey needs for annual work planning
- PAVE = System for constructions, routes, trails and archaeological sites (launched 10/2017).



File: <u>GIS_for_PA_management_PWF.pdf</u>

Management of protected areas in Finland: policy, planning and participation:

P&WF has been publishing "Principles of Protected Area Management in Finland" since the beginning of 1990's. Latest version is from 2016. It is meant for the personnel of the P&WF, for other environmental organizations and for all stakeholders. It equalizes the management of protected areas and help stakeholders to understand the concept for managing of PAs. It helps to make management plans shorter, because all the principles does not have to be repeated in each of the management plan. Link to management principles: https://julkaisut.metsa.fi/julkaisut/show/2005



	Wey conservation and other values Critical pressures and threats Goals Participation Objectives Participation Other measures Management measures Zonation Impact evaluation Operational planning needs Pure 2018.pdf
12:00	Lunch
	Drive to Haltia
14:15 Haltia, Finish Nature Centre and Nuuksio National Park Tom Selänniemi	 Haltia, Finish Nature Centre was opened in 2013 and has reached annually 180 000 visitors. The idea is to introduce all protected areas in Finland in addition to Nuuksio national park. Operative budget is 1,6 M€, of which incomes cover 600 000 € and the rest is divided to cities of Helsinki metropolitan area (80 %) and P&WF (20%). Metsähallitus, P&WF is in charge of running the nature centre. Main services are nature guiding, exhibition, nature schools and hosting meetings and seminars. Finnish Nature Centre Haltia, designed by Rainer Mahlamäki, was the first public building built from prefabricated solid-wood panels. Everything except the basement is made entirely of wood. It has modern ecotechnology - geothermal heat, solar collectors, a grass-decked roof, self-adjusting air-conditioning and forward looking lighting. The inspiration for the architecture design has come from the culture of Kalevala and its myths. The nature centre got European Museum of the year award on
HALTIA THE FINNISH NATURE CENTRE	 2015. Haltia has network of 50 partner enterprises, which have more than 100 certified guides. Web: <u>https://www.haltia.com/en/haltia-the-finnish-nature-centre/;</u>
16:00 Nuuksio National Park, Touko Heikkinen	Visiting two kilometers long Lamprey trail in Nuuksio NP. The trails introduces the ecology of flying squirrel, active meadow management, restoration of planted pine forest to become valuable old growth mixed forests and restoration of small streams.

T7:50 → Drive to Eerikkilä	
Da	ay five: Thursday 27.9.2018
	y nvc. muisuay 27.3.2010
7:30 →	Breakfast
9:00 Arto Ahokumpu	 Personnel in a regional unit Lakeland MetsähallitusP&WF has a central unit and regional units. As an example regional unit Lakeland is in charge of the management: nineteen national parks two hiking areas four visitor centres and two heritage farms other state owned protected areas (150) and Natura 2000 sites (783) It is doing the work with 71 permanent and 20 man years seasonal workers in 17 offices or visitor centres. Regional Director leads the organization, Protected area management planning team consist of five person and is in charge of planning activities, giving permissions and making appropriate assessments. Nature and cultural heritage team has 16 conservation biologists, which make nature inventories, monitoring, operational planning and implement management measures. The biggest team is for recreation and nature tourism, of which ca. 50 people are working in the field and in the visitor centres. Additionally, a unit has a communication officer for PR activities and a development manager for projects. Volunteers and prisoners help permanent staff in the field. File: <u>MH personnel and organization.pdf</u>
9:30 - Liesjärvi NP, Lakeland region Sari Airas	Customer services in Lakeland area, Healthy Parks Healthy People initiative; digital services Special values of conservation in Western Lakeland:



	youth to physical activities and recreation in
	nature" This is good example on business co-operation which combines public interest, nature, youth and health experience. Example of ecosystem services.
	<u>Eerikkila, ENG.pdf</u>
	Links: <u>https://www.eerikkila.fi/en/</u>
11:30	Walk to the Häme visitor centre& coffee
12:15 Liisa Kajala	 Sustainable Tourism and Visitor Monitoring in Protected Areas Key facts on Metsähallitus visitor services: 25 nature centres maintained by P&WF or by entrepreneurs Co-operation with nature tourism entrepreneurs: more than 600 contracts nationwide Nationalparks.fi: over 12 million page views (all language versions together); more than 2 million unique visitors Online maps from Excursionmap.fi: 4 million visits, 1,7 million unique visitors Ways of ensuring sustainability in protected areas: Principles of sustainable tourism, joint national work for protected areas, historical sites and world heritage sites
	 Plans for sustainable tourism, including indicators for monitoring sustainability, and limits of acceptable change (LAC) - all main tourist destinations has a plan Cooperation agreements with enterprises operating in or adjacent to the national parks In some popular tourist destinations quality programs EUROPARC Charter for Sustainable Tourism (Koli NP, Syöte NP, Pallas-Ylläs NP)
	Standardized visitor monitoring system across the network of PA: <u>https://www.naturvardsverket.se/Documents/publikation</u>
PRINCIPLES OF SUSTAINABLE TOURISM Autional Parks, Nature Sites, Historical Sites and World Heritage Sites 2016	er/620-1258-4.pdf Visitor counting is done constantly in all major PAs like national parks (totally 60 areas). Visitor surveys are done once in a five years. Continuous feedback is collected in visitor centres and in web. All data is stored in ASTA system.
METSÄHALLITUS PARKS & WILDLIFE FINLAND	 P&WF developed a method of estimating visitor spending effects in 2010 based on USA experience. This information has been widely used in communication. Visitor spending effects Money spent on the management and services of national parks and other PAs comes back many-

<section-header><section-header><section-header><section-header><section-header><section-header></section-header></section-header></section-header></section-header></section-header></section-header>	 fold through local private businesses and creates a plenty of jobs On average, 1 EUR public investment in the services of national parks results in 10 EUR return to local economies Results from years 2013–2016: perceived health and wellbeing benefits: According to visitor surveys in 2015-2017, 87% of visitors to protected areas and historical sites experienced that the visit had a fairly or very high impact on their health and wellbeing The average health and well-being effect as perceived by the visitors was 4.36 on a scale from 1 to 5.
	 Conclusions: Visitor monitoring is not an option, but a necessity Important to make visitor information visible and tangible for all Decision-makers at all levels prefer numbers Using visitor monitoring information data pays back many-fold Monitoring means inflexibility, if one is to obtain comparable data across areas and time Sustainable tourism and visitor monitoring 2018.pdf Benefits from nature: http://www.metsa.fi/web/en/wellbeing-from-nature
13:30	Lunch in Eerikkilä
14:30 - Visit Korteniemi heritagefarm	Presentation on the functions of Korteniemi heritage farm
Anne Halla-Aho Marianne Väinämö	The purpose of the heritage farm is to preserve the cultural landscape, old buildings and species reliant on cultural heritage, as well as, to preserve folklore. The grounds, including the buildings, gardens and crops of the former forest ranger estate, have remained almost unchanged for over a hundred years. During summer, life on the estate is very much like it was in the 1910s. During summer the farm is home to indigenous Finnish farm animals: horse, cows, sheep, chickens and a rooster. Old traditionally Finnish crops are farmed in both the estates gardens and fields by traditional methods. Rye is cut with scythes, dried on racks and threshed with flails in the drying barn.

	The farm is open for public, visitors are also welcome to partake in the farm's daily chores, as well as work days during which the whole community helps out at the farm or take part in work demonstrations. Themed tours for groups are available for a fee. Many events are organized during the summer like insemination and harvesting.
	http://www.nationalparks.fi/korteniemi
20:30 - 21:30	Study tour group internal meeting for discussing the experiences during the visit.

Day six: Friday 28.9.2018

7:30 →	Breakfast
7:30-9 Drive to Liesjärvi National Park Ari Lahtinen, Teijo Heinänen, Teemu Rintala, Kimmo Syrjänen	 Breakrast Several sites were visited in Liesjärviin order to introduce Habitat types as Boreal forests (9010 Western Taiga), restoration of Bog Woodland (91D0) - quality (representativeness) of the boreal forests is mainly defined by the amount of dead wood, min. requirement as significant is to have dead wood more than 20 m3/hectare. Increasing of dead wood, creating small openings in the tree canopy, using the fire as a management tool; active management is important for improving of the quality of habitats, especially in the areas which have former commercial forestry history. Also many species, especially insects benefit of active management and restoration. Habitat mapping in practice using GIS system and hand device; Finland conducted exhaustive habitat mapping in all Natura 2000 sites 2001 - 2013 collecting basic data from more than 800 000 compartments. The work was done by the permanent or temporary workers of P&WF. The data form a basis for management planning, operational planning, implementing management measures and conducting appropriate assessments for the projects.
11:50	Lunch in Liesjärvi Wilderness Center
Drive to Komio Natura 2000 site	three sites to be visited
Ari Lahtinen, Teijo Heinänen, Teemu Rintala, Kimmo Syrjänen	 Species inventory and monitoring in practice; the window traps were used in Komio area for 15 years for invertebrate inventories and monitoring; data is collected once a week and analyzed during the winter time mainly by the staff of P&WF

<image/>	 Restoration of eskers, forest ecosystems and sunlit habitats (9060 Coniferous forests on, or connected to, glaciofluvialeskers); Kylmänkukka - pasque flower (Pulsatillssp) is threatened species which has been reintroduced to Komio area. This kind of species conservation projects are possible only by EU Life fund support. Also special program has implemented for reintroducing Harjusinisiipi, Eastern baton blue (Pseudophilotesvicrama) and making habitat suitable for it. The work includes opening of the esker habitat and keeping it open by grazing. EU agri-environment support enable the private farmers to bring and keep cows on the field. More information on Light and Fire Life-project http://www.metsa.fi/web/en/lightandfirelife https://www.youtube.com/watch?v=hJ8qta7hj1s
15:30	Drive to Helsinki - Vantaa,
	Accommodation
Saturday 29.9.2018	
Flight back to Pristina and by bus to Skopje	

Recommendations based on the findings during the study tour to Finland

- 1) Protected area management and nature conservation should be primarily financed from the state budget complementing with other sources.
- 2) A competent expert body for nature conservation should be established for developing methods, creating GIS systems and training people for nature conservation, with sufficient funding and personnel.
- 3) Proper management of protected areas and Natura 2000 sites requires substantial increase in human resources and educated people (natural sciences) to work in the responsible authorities.
- 4) The role of government institutions should be evaluated and overlapping of responsibilities minimized. Responsibility for management of protected area should be solely in the nominated protected area administration in charge.
- 5) Competent expert body for nature conservation to be established, should compile national habitat interpretation manual, decide the data content (parameters) for habitat and species inventories and draw protocols for monitoring.
- 6) It is necessary to invest in new technology, e.g. create national databases on habitats and species with GIS and introduce remote sensing and Lidar technology.
- 7) It is recommendable to develop a new model for the zonation in management plans for protected areas and Natura 2000 sites using experiences e.g. from Finland and taking into account IUCN criteria and requirements of Habitat and Bird Directives.
- 8) It is important to increase public environmental awareness with campaigns, events, media, info centres, and better education for the importance of the biodiversity and natural values, starting with the smallest children and decision makers.
- 9) Voluntary work is common in many countries and special programs should be introduced to encourage people to participate in management and monitoring of protected areas.
- 10) It is important to recognise and try to measure the benefits that protected areas bring to the society and use that information in communication and in developing schemes for ecosystem service payments.

Presentations during the study tour to Finland 22.9. - 29.9.2018

	PRESENTER	PRESENTATION	
Mir	istry of the Environment, Finl	and	
1	Marina von Weissenberg	<u>MoE Strategy 2030.pdf</u> <u>Natura 2000 legislation.pdf</u> <u>Natura network in Finland.pdf</u> <u>N2000 management_strategy.pdf</u>	
2	Antton Keto	Water_manangement_Finland_240918.pdf	
Luo	mus, Natural Historical Muser	um of Helsinki	
3	Leif Schuman	Role of Luomus in sp conservation.pdf	
4	Kari Lahti	Luomus_species_data_service.pdf	
5	Jaakko Mattila	Luomus_collections.pdf	
6	Jere Kahanpää	Luomus_digitizing.pdf	
Finr	Finnish Environmental Institute, SYKE		
8	Petri Ahlroth	<u>SYKE in brief.pdf</u> <u>SYKE_international_referensses_EN.pdf</u>	
9	Sari Mitikka	Monitoring of inland waters.pdf	
10	Pekka Härmä	<u>Corine Land Cover.pdf</u>	
11	Terhi Ryttäri	Direktive vascular plant monitoring.pdf	
12	Janne Heliölä	Syke_buterflies monitoring.pdf	
13	Juha Pöyry	Finnish moth monitoring scheme.pdf	
14	Raimo Virkkala	<u>Bird monitoring.pdf</u>	
15	Niko Leikola	Natura_2000 Standard dataform update.pdf	
Me	Metsähallitus, Parks and Wildlife Finland		
16	Stig Johansson	Parks and Wildlife Finland.pdf	
17	Päivi Rosqvist	<u>Communications_PWF.pfd</u>	
18	Johanna Ala-Reini	<u>GIS_for_PA_management_PWF.pdf</u>	
19	Mervi Heinonen	PA Management Planning_PWF_2018.pdf	
20	Arto Ahokumpu	MH_personnel and organization.pdf	
21	Sari Airas	Customer Services in P&WF.pdf	

22	Liisa Kajala	Sustainable tourism and visitor monitoring 2018.pdf
Eerikkilä, Sport and Outdoor Resort		
23	Olli Pekka Hakala	<u>Eerikkila, ENG.pdf</u>